

Region 11: Guadalupe Regional Flood Planning Group Meeting

Wednesday, April 5, 2023 2:00pm

Agenda Item 1 Call to Order

- 1. Attendance
- 2. Individuals attending in-person, please sign-in

Agenda Item 2 Welcome

Agenda Item 3
Approval of
Meeting Minutes

1. Approval of meeting minutes from January 4, 2023 Region 11 RFPG Meeting.

Meeting Minutes

Region 11 Guadalupe Regional Flood Planning Group Meeting January 4, 2023 at 2:00 PM

Guadalupe-Blanco River Authority River Annex (905 Nolan Street, Seguin, TX 78155)

Roll Call:

Voting Member	Interest Category	Present (x) / Absent () / Alternate
		Present (*)
Doug Miller	Agricultural	X
Melissa Reynolds*	Agriculturur	
John Johnston	Counties	X
Lon Shell	Counties	X (arrived at 2:05pm)
Bobby Christmas	Electric Generating Utilities	X
Annalisa Peace	Environmental	X
Bill Barker*	Environmental	
Doug Sethness	Flood districts	*
Jennifer Urban*	Flood districts	
Kevin Stone	Industries	
Joseph Pantalion	Municipalities	X
John Espinoza*	Municipalities	
Ken Gill	Municipalities	X
Dr. Kimberly Meitzen	Public	X
R. Brian Perkins	River Authorities	X
Charlie Hickman*	River Authorities	
Tara Bushnoe	River Authorities	X
Gian Villarreal	Cmall Business	X
Tami Norton*	Small Business	
Ronald (Ron) Fieseler	144	X
Ben Eldridge*	Water Districts	
Steven Fonville	Water Utilities	X

Non-voting Member	Agency	Present(x)/Absent()/ Alternate Present (*)
Sue Reilly	Texas Parks and Wildlife Department	Х
Beth Bendik*		
Hollie Hischer Bierbauer	Texas Division of Emergency Management	
Jami McCool	Texas Department of Agriculture	Х
Kristin Lambrecht*	Texas Department of Agriculture	
Allen Nash	Texas State Soil and Water Conservation	
	Board	
Kris Robles	General Land Office	X
Teresa Williams*	General Land Office	
Ryke Moore	Texas Water Development Board (TWDB)	X
Joel Klumpp	Texas Commission on Environmental	
	Quality	
Don Durden	Public	X
Doris Cooksey	Region 12 Liaison	X
Patrick Brzozowski	Region 10 Liaison	
Scott Hartl*		

Quorum:

Quorum: Yes

Number of voting members or alternates representing voting members present: 14

Number required for quorum per current voting positions of 15: 8

Other Meeting Attendees:

Lauren Willis, GBRA (Facilitator)
Ram Mendoza, GBRA (IT)
Jay Scanlon, Freese & Nichols, Inc.
Adam Conner, Freese & Nichols, Inc.
Velma Danielson, Blanton & Associates

James Blount, TDEM

Joyce Yannuzzi, Senator Campbell's Office

Tim Crow, City of Gonzales Kathy Roecker, City of Kyle

Christopher Willis, City of New Braunfels

Kelly Fuller, Guadalupe County Sarah Weber, Doucet Engineers

All meeting materials are available for the public at: http://www.guadalupeRFPG.org

AGENDA ITEM NO. 1: Call to Order

Chairman Miller called the meeting to order at 2:00 PM. Lauren Willis called roll of the planning group members to record attendance and a quorum was established.

AGENDA ITEM NO. 2: Welcome

Chairman Miller welcomed members to the meeting.

AGENDA ITEM NO. 3: Approval of minutes from the December 7, 2022 Region 11 RFPG Meeting.

Chairman Miller opened discussion on approving the minutes from the December 7, 2022 Region 11 RFPG Meeting.

A motion was made Ron Fieseler to approve the December 7, 2022 Region 11 RFPG Meeting minutes. Brian Perkins seconded the motion. The meeting minutes were approved by consensus.

AGENDA ITEM NO. 4: Region 11 Guadalupe RFPG Chair Updates

Chairman Miller did not have any updates for the RFPG.

AGENDA ITEM NO. 5: Texas Water Development Board (TWDB) Updates

Ryke Moore reviewed the following items: (1) TWDB is looking forward to receiving the final plan by January 10th and (2) TWDB staff is reviewing the invoice submitted.

AGENDA ITEM NO. 6: Guadalupe Region 11 RFPG Sponsor Guadalupe-Blanco River Authority (GBRA) Updates

Lauren Willis reviewed the updates made to the Resources tab on the guadalupeRFPG.org website and stated that about \$12,000 from GBRA will be moved over to the technical consultant for Task 12.

AGENDA ITEM NO. 7: Discussion and potential action regarding the solicitation to fill the vacant voting position in the River Authorities interest category.

Lauren Willis reviewed the one application received for the River Authorities position.

Chairman Miller opened discussion of nominating Tara Bushnoe from the Upper Guadalupe River Authority (UGRA). A motion was made by Kimberly Meitzen to appoint Tara Bushnoe to the open River Authorities position. Bobby Christmas seconded the motion. The motion was approved by consensus.

AGENDA ITEM NO. 8: Consider nominating and potential action electing RFPG Officers for 2023 (Chair, Vice Chair, Secretary and two members-at-large).

Chairman Miller opened the floor to discussion and reviewed the individuals currently holding the RFPG Officers positions.

A motion was made by Jennifer Urban to re-nominate and elect the officers currently serving as Chair, Vice Chair, Secretary and two members-at-large. Lon Shell seconded the motion. The motion was approved by consensus.

AGENDA ITEM NO. 9: Discussion and potential action regarding Region 11 RFPG Technical Consultants work and schedule.

Jay Scanlon overviewed the agenda, reviewed the comments received by the public on the draft, and reviewed the Look Ahead calendar.

a. Discussion and potential action approving additional recommendations to Chapter 8: Legislative, Administrative, and Regulatory Recommendations.

Jay Scanlon reviewed the updates to Chapter 8 previously discussed at the December 7, 2022 meeting. No action was taken.

b. Discussion and potential action adopting the Final Guadalupe Regional Flood Plan approving for submittal to the TWDB by January 10, 2023.

Chairman Miller opened the floor to discussion.

A motion was made by Ken Gill to adopt and approve the submittal of the Final Guadalupe Regional Flood Plan by January 10, 2023 to the TWDB. Brian Perkins seconded the motion. The vote passed by a vote of 14 Ayes, 0 Nays.

AGENDA ITEM NO.10: Consider date and agenda items for next meeting

The next meeting will be held on Wednesday, February 1, 2023 at 2pm at the GBRA River Annex – 905 Nolan Street, Seguin, TX 78155. There will not be a meeting held in March.

AGENDA ITEM NO. 11: Public General comments (Public comments limited to 3 minutes per speaker)

Ron Fieseler gave an update on the Region 10 Lower Colorado Flood Planning Group and Doris Cooksey gave an update on the Region 12 San Antonio Flood Planning Group.

AGENDA ITEM NO. 12: Adjourn

Brian Perkins made a motion to adjourn. The motion was seconded by Lon Shell. The motion passed by unanimous consent.

The meeting adjourned at 2:24PM by Doug Miller.		
Approved by the Region 11 Guadalupe RFPG at a meeting held on April 5, 2023.		
Brian Perkins, SECRETARY		
 Doug Miller, CHAIR		

Region 11 Guadalupe RFPG Chair Updates

Agenda Item 4

Texas Water Development Board Updates

Agenda Item 5

Updates

Guadalupe Region 11 RFPG Sponsor – GBRA

Agenda Item 6

Agenda Item 7

Presentations

A. Texas General Land Office (GLO) Funding and Ongoing Studies Update



CDBG-MIT Grant and Ongoing Studies Update



What Does the GLO Do?

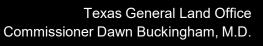
- Manages state owned land and mineral rights
 - State Map Archives
- Manages Texas beaches and state tidelands out to 3 leagues (10.35 statute miles) from the high tide mark.
- Manages the Permanent University Fund and Permanent School Fund
- The Veterans Land Board and Veterans Cemeteries
- State's agent for HUD Community Development Block Grant -Disaster Recovery and Mitigation Funds



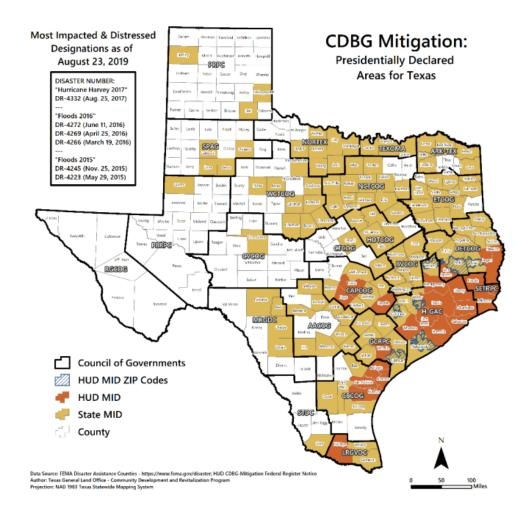
CDBG-DR/MIT Grants

- For each grant HUD publishes a set of regulations in the Federal Register. They are different for each grant and often changed during the grant. In general, these grants must be spent to benefit Low to Moderate Income families, be tied back to a disaster event, cannot be spent to support general functions of government, and have a deadline, past which the funds are no longer available.
- We currently have a grant portfolio of \$13.7B of which \$7.34B is remaining. Almost all of these funds are contracted or obligated to a subrecipient.
- The portfolio is divided among 10 Grants, 1 of which is just beginning, 2 are beginning to mature, 3 are at the midpoint of their cycle, 3 are about to enter the funds reallocation phase and 1 is beginning to close out









Website: https://recovery.texas.gov/

Email: cdr@recovery.texas.gov

Mitigation Grant

- Allows for mitigating of future disaster damage but must reach back to counties or Zip codes federal declared for individual assistance, and address issues from, the 2015 Flood (Memorial Day) 2016 Flood (Labor Day), Hurricane Harvey and the 2018 South Texas floods
- 140 Counties and 8 additional Zip codes are eligible
- Some counties are designated HUD most impacted, and some are designated State most impacted
 - Most impacted designation effects allocations of funds
- Total grant is \$4,301,841,000 but it is broken down by disaster
- The Mitigation Grant has \$4,085,564,931 remaining, almost all of it is allocated or contracted to projects



Mitigation Grant Allocation

- These funds must be 50% spent and reimbursed to the state by HUD no later than December 1, 2027, and 100% spent and reimbursed by December 1, 2033
- Some programs are nearing their completion and remaining funds can be reallocated
- Resilient Communities Program and Local Hazard Mitigation Plan Program are taking applications

Programs	HUD Most Impacted and Distressed	State Most Impacted and Distressed	Total Allocation
2015 Floods State Mitigation Competition	\$23,048,475.00	\$23,048,475.00	\$46,096,950.00
2016 Floods State Mitigation Competition	\$74,648,350.68	\$74,648,350.68	\$149,296,701.36
Hurricane Harvey State Mitigation Competition	\$492,261,589.49	\$483,443,227.62	\$975,704,817.11
2018 South Texas Floods State Mitigation Competition	\$2,023,620.00	\$2,023,620.00	\$4,047,240.00
Harris County Mitigation Method of Distribution	\$750,000,000.00	-	\$750,000,000.00
Regional Mitigation Program (COG MOD)	\$933,597,000.00	\$233,400,000.00	\$1,166,997,000.00
HMGP: Supplemental	\$50,000,000.00	\$50,000,000.00	\$100,000,000.00
Coastal Resiliency Program	\$20,459,731.00		\$20,459,731.00
Housing Oversubscription Supplemental	\$320,000,000.00	\$80,000,000.00	\$400,000,000.00
Resilient Home Program	\$80,000,000.00	\$20,000,000.00	\$100,000,000.00
State Project Delivery	\$64,527,615.00	\$64,527,615.00	\$129,055,230.00
Hazard Mitigation Plans	\$15,000,000.00	\$15,000,000.00	\$30,000,000.00
Resilient Communities Program	\$50,000,000.00	\$50,000,000.00	\$100,000,000.00
Regional and State Planning	\$57,545,640.27	\$57,545,640.26	\$115,091,280.53
State Administration	\$107,546,025.00	\$107,546,025.00	\$215,092,050.00
Total	\$3,040,658,046.44	\$1,261,182,953.56	\$4,301,841,000.00





Questions?



Agenda Item 8

Discussion regarding Region 11 RFPG Technical Consultants work and schedule.

A. Discussion and potential action approving additional recommendations to Chapter 8: Legislative, Administrative, and Regulatory Recommendations.

B. Discussion on proposed methods for ranking recommended flood projects in the state flood plan.

C. Discussion on use of funds in Task 12 and/or Task 13 to enhance Flood Management Evaluations (FMEs) and Flood Mitigation Projects (FMPs) in the Final plan.





Comments from the Public

Updates / Ongoing Activities

Revised Chapter 8 recommendations*

Look Ahead

Public Comments

Public Comments Received via comments@guadaluperfpg.org for January 5, 2023 through April 4, 2023

	Topic	Comment
	Additional	National Wildlife Federation – Informed that they submitted their comments
	Comment on the draft plan	on the draft plan by the deadline of October 7 th and not after. (corrected in the Final Plan)
	Appreciation	Hill Country Alliance and Texas Parks and Wildlife were among some that thanked the RFPG team for sharing the location of the post of the Final Plan.
	Seeking Confirmation	Kyle TX Councilperson asked for confirmation of February 1st meeting cancellation.
Acr.	Data Inquiry	Citizen (no contact information provided) asked about gathering information about low water crossings in Texas – specifically the hazards and warnings needed about low water crossings.



Public Comments Received via comments@guadaluperfpg.org for January 5th through January 27th, 2023

Topic	Comment
Additional Comment on the Draft Plan	National Wildlife Federation – Informed that they submitted their comments on the draft plan by the deadline of October 7 th and not after. (corrected in the Final Plan)



Texas Disaster Information System (TDIS) Model Management System – upload before March 2023

Task 12 FMEs Underway

Potential Additional FMXs
Collating and will begin outreach

Potential Additional FMXs (future consideration)

Name

Assessment of Flood Mitigation and Performance of Nature-based Solutions (Verify eligible Sponsor and data)

GIS Modeling of Significant Karst Areas for Purchase Protection (Verify eligible Sponsor and data)

Caldwell County - Future FMPs

(Potential FMPs resulting from ongoing study – potential > 20)

Victoria County Floodplain Study/Modification

(Possible FME from public comment – Need to verify eligible Sponsor)

Guadalupe River Channel Cleanup

(Possible FME from public comment – Need to verify eligible Sponsor)



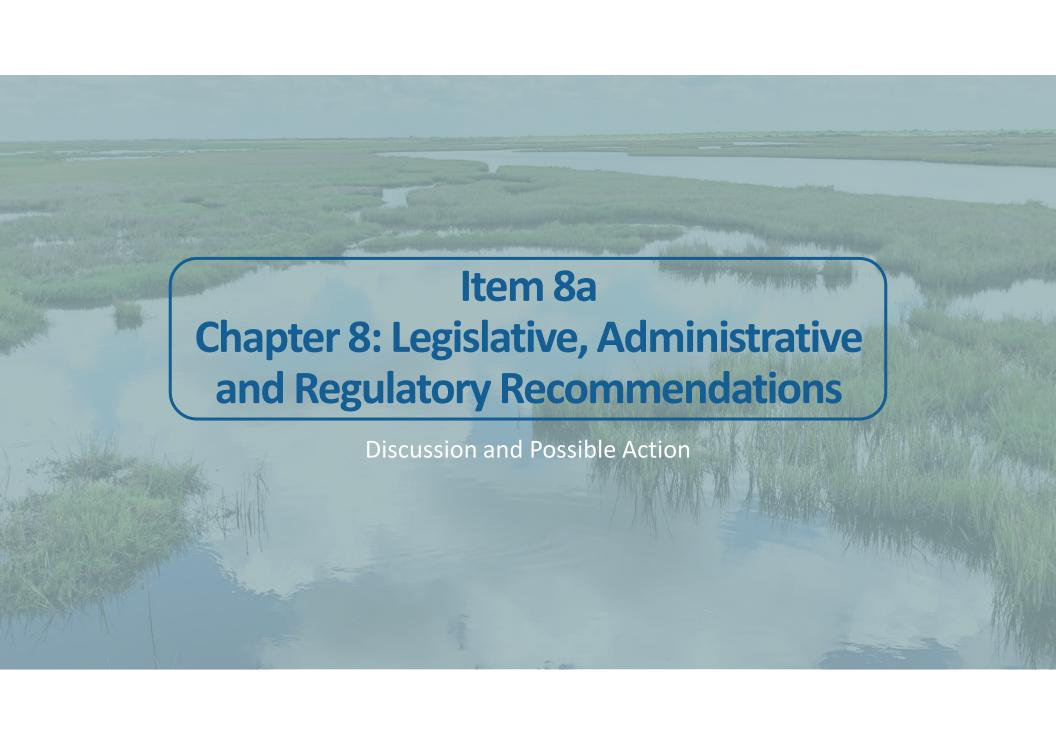
Name

Cypress Creek Regional Detention

(Possible FMP resulting from ongoing study)

City of New Braunfels – Future FMPs

(Potential FMPs resulting from ongoing study*)



 Suggestions received during public review of the Draft Regional Flood Plan

- Limited time for discussion
 - Focused on Legislative Recommendations
 - Future consideration of Regulatory and Administrative
- Posted for potential action, but not required
 - Several could be recommendations the RFPG adopts for itself to address in the next cycle, or
 - Pass to TWDB for consideration (consistancy across Plans)

Recommendation Type	Potential Recommendation
#1 Regulatory RFPG or TWDB	Hydraulic Modeling: Require the use of Manning's n-values and channel conditions that would be likely if a channel or project is not maintained.
#2 Regulatory RFPG or TWDB	Hydrologic Modeling: Require the use of ultimate development land use conditions in the development of future flows for regulation of floodplains and development of FMPs.
#3 Administrative TWDB	Encourage the use of storm shifting to validate 100-yr (1% AEP) storm estimates and to provide a broader understanding of flood risk.

Ch	apte	r 8 –	
Ad	ditio	nal	
Re	comi	men	d-
ati	ons f	or	
Co	nside	erati	on

	Recommendation	Potential Recommendation
	Туре	
	#4	Increase funding for Nature Based Solutions and
	Administrative	reduce hurdles to their incorporation into the
	TWDB	Regional Flood Plans by: Increased training on
		accurate BCAs; Improving modeling methods;
		Expanding "negative impacts" to include
		environmental resources; Incentivize
		collaboration/prioritization of NBS
70	#5	Ensure TWBD's BCR tool includes Social and
	Administrative	environmental benefits; Reduced negative
les.	TWDB	environmental impacts; as well as damage
		reduction

Recommendation Type

#6
Administrative
TWDB

Potential Recommendation

Recognize impacts of land development codes and development have on flooding: Educate counites on floodplain management authority (8.1.11); Promote and fund NBS; consider policy changes to allow Counties or Groundwater Conservation Districts to protect aquifer storage and recovery features (karst, fracture zones, sinkholes); Partner with other agencies to incorporate flood considerations (e.g. TxDOT)

Recommendation Type	Potential Recommendation
#7 Legislative	Fund a Texas Water Initiative similar to Louisiana's with a robust program on use and adoption of NBS
#8 Administrative TWDB	Fund training and technical resources to advance understanding and adoption of NBS and best practicies for maintaining floodplains and other natural mitigation features* (very similar w/#4)
#9 Administrative TWDB	Utilize all available state and federal programs to prioritize the preservation and restoration of natural flood mitigation features.

Recommendation Type	Potential Recommendation
#10 Administrative RFPG or TWDB	Review submitted FMEs, FMPs, and FMSs to determine feasibility to augment with NBS aspects.
#11 Administrative RFPG or TWDB	Refine 'future conditions analysis" to better incorporate climate change*
#12 Regulatory <i>RFPG</i>	Incorporate additional/higher floodplain management standards* (8.1.2)

Recommendation Type	Potential Recommendation
#13 Administrative RFPG or TWDB	Refine assessment and identification of flood mitigation needs to include additional "critical facilities" such as industrial facilities, superfund sites, or other similar facilities that may pose a high risk to surrounding communities.*
#14 Administrative RFPG	RFPG should consider means to increase participation by using a combination of in-person and virtual activities/meetings.
#15 Administrative RFPG or TWDB	Refine "no negative impact" to include no impact to natural infrastructure.*





 Statute and rules require TWDB to include a ranked list of FMXs in the State Flood Plan

Ranking IS:

 Intended to identify areas with worst existing risk of flooding, identify solutions that reduce most risk to life and property.

Ranking IS NOT:

• A method for allocating state funding. Future state funding prioritization will be determined via a separate process. It is anticipated that ranking will be one of the multiple factors considered in funding prioritization.



• TWDB provided –

Supporting Information
Proposed Ranking Criteria and Weight
Flood Management Evaluations (FME) Workbook
Flood Mitigation Projects (FMP) Workbook
Flood Management Solutions (FMS) Workbook

Feedback requested via <u>ONLINE FEEDBACK</u>
 <u>FORM</u> due 4/14.

State Flood Plan - FME Ranking Methodology

ř	D ~	Name	Rani	
ľ		GBRA FEMA Cooperating Technical Partners (CTP) Modeling and	Kelli	
١.	111000108			28
		Guadalupe County Drainage Improvements Study		101
1	111000109	duadatupe County Drainage Improvements Study		101
١.	111000110	Guadalupe County Voluntary Buyout Program Project Planning		101
•		Guadalupe County LWC Project Planning		101
ŀ	111000111	Kerr County Center Point Storm Drainage Infrastructure Project		101
	111000122			108
•		Kerr County Dam Integrity Study		108
		Upper Guadalupe River Authority Evaluation of Water and		
1	111000127	Sediment Control Facilities		108
1	111000112	Hays County Dam Inundation Maps		113
10-		Hays County Harden Critical Infrastructure Project Planning		113
		Hays County Community Flood Mitigation Project Planning		113
1	111000096	Comal County Evacuation and Dam Safety Plan		162
1	111000097	Comal County Low Water Crossing Improvements Project Planning		162
1	111000098	Comal County Voluntary Buyout Program Project Planning		162
1	111000099	Comal County Retention Dam Project Planning		162
1	111000107	Gonzales County Voluntary Buyout Program Project Planning		224
1	111000128	Victoria County Planning and Development Standards Study		252
1	111000129	Victoria County Drainage Improvements Study		252
1	111000130	Victoria County FIRMs		252
1	111000132	Victoria County Bridge Improvements Project Planning		252
-	111000133	Victoria County Voluntary Buyout Program Project Planning		252
1	111000124	Kerr ISD Storm Drainage Infrastructure Project Planning		290
Ŀ	111000054	City of San Marcos Regional Detention Study		328

- FME ranking criteria:
 - Structures, population, critical facilities, LWC, roads, and farm/ranch acres at 100-yr flood risk in FME area
- Region 11's highest ranking FMEs are basin or county-wide studies of various types
- Region 11's lowest ranking FMEs are municipality-sponsored project planning FMEs.

State Flood Plan - FME Ranking Methodology

	Caldwell County Emergency Service District #4 Fire Station 2 Project	
111000007	Planning	2198
111000016	City of Flatonia WWTP Floodproofing Project Planning	2198
111000022	City of Kerrville Pinto Trail Project Planning	2198
111000026	City of Kerrville Hill Country Drive at SH 16 Project Planning	2198
111000029	City of Kerrville Circle Avenue Drainage Channel Project Planning	2198
111000030	City of Kerrville Jack Drive - Undersized Inlet Project Planning	2198
111000039	City of Mountain City Repetitive Loss Structure Mitigation Study	2198
111000047	City of New Braunfels Hunters Creek Regional Project Planning	2198
	City of New Braunfels Dry Comal Creek West Watershed Project	
111000049	Planning	2198
	City of Wimberley Green Acres Dr. at Fire Station Low Water	
111000088	Crossing Project Planning	2198
	City of Wimberley Little Ranches at Panther Creek Low Water	
111000094	Crossing Project Planning	2198
	City of Wimberley Hoots Holler Low Water Crossing Project	
111000095	Planning	2198
	DeWitt County (City of Nordheim) Flash Flood Mitigation Project	
111000105	Planning	2198
	Victoria County Drainage Improvements around County EOC	
111000131	Project Planning	2198
	City of Kerrville Clay Street Drainage and Kroc Center Detention	
111000148	Pond Spillway Improvements	2198.

Region	Average of FME
v	Ranking 📢
14	577
4	769
9	906
6	917
2	1001
7	1047
3	1076
5	1079
1	1166
11	1181
8	1276
15	1480
13	1515
10	1521
12	1606

State Flood Plan - FMP Ranking Methodology

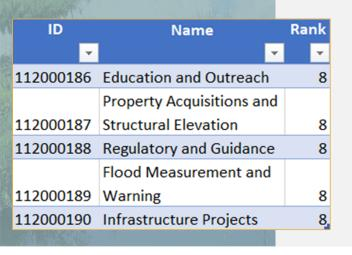
- FMP ranking criteria:
 - 60% Based on structures, population, critical facilities,
 LWC, roads, and farm/ranch acres removed from 100-yr floodplain
 - 2.5% percent NBS by cost
 - 2.5% BCR
 - 5% Water Supply Benefit (Y/N)
 - 30% Based on Project Details data on depth of flooding, flood risk reduction, life/safety, SVI, multiple benefits, environmental benefits, mobility
- Region 11's highest ranking FMPs are large-scale projects with high-risk reduction benefits quantified.
- Region 11's lowest ranking FMPs are non-structural projects like generators, warning systems.

State Flood Plan - FMP Ranking Methodology

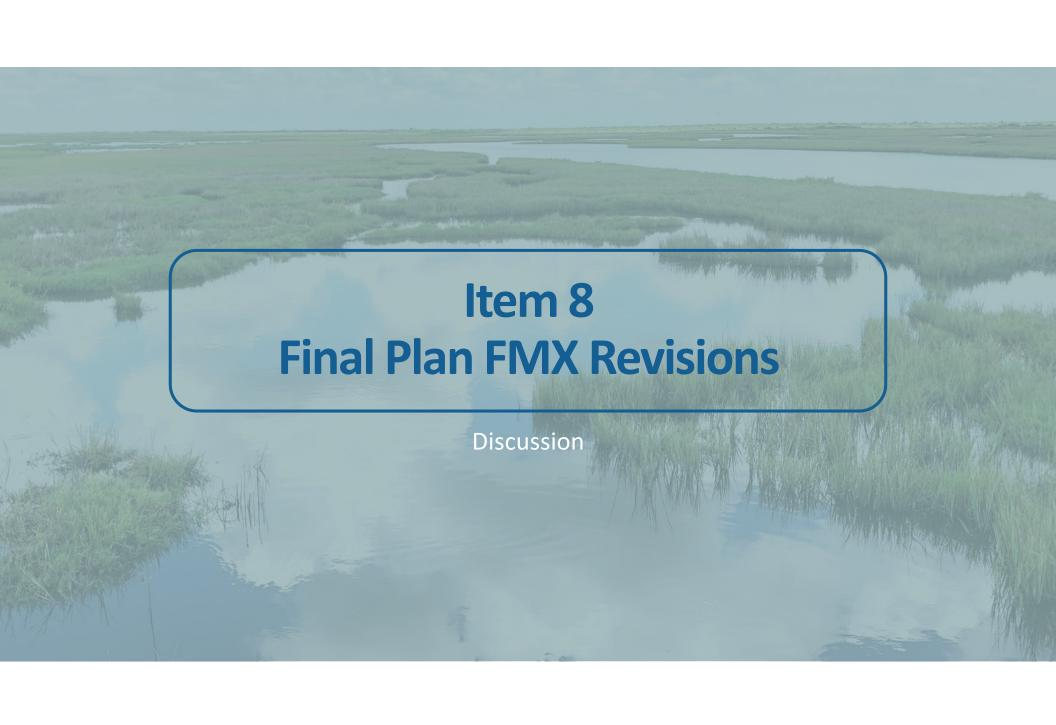
113000026 Purgatory Creek Channel Improvement 113000044 Regional Detention on Bear Creek 113000065 City of Seguin Regional Detention Southwest of Seguin City Limits Project 113000066 City of Seguin - Culvert Improvements at Guadalupe River Drive Project 113000068 City of Victoria Detention Structure Located Upstream of State Highway 113000069 Guadalupe County Detention on York Creek Project 113000037 Baldridge Creek Channel and Culvert Improvement and Detention Pond 113000036 Baldridge Creek Regional Detention Pond 113000001 Detention on the Blanco River 113000040 Regional Detention South of Mountain Crest Drive 113000047 Regional Detention on Peach Creek 113000010 65ft Channel Modification and Additional Culvert	↓ Î
113000044 Regional Detention on Bear Creek 113000065 City of Seguin Regional Detention Southwest of Seguin City Limits Project 113000066 City of Seguin - Culvert Improvements at Guadalupe River Drive Project 113000068 City of Victoria Detention Structure Located Upstream of State Highway 113000069 Guadalupe County Detention on York Creek Project 113000037 Baldridge Creek Channel and Culvert Improvement and Detention Pond 113000036 Baldridge Creek Regional Detention Pond 113000001 Detention on the Blanco River 113000040 Regional Detention South of Mountain Crest Drive 113000039 Wilson Creek - Green Acres Dr. Improvement 113000047 Regional Detention on Peach Creek 113000010 65ft Channel Modification and Additional Culvert	24
113000065 City of Seguin Regional Detention Southwest of Seguin City Limits Project 113000066 City of Seguin - Culvert Improvements at Guadalupe River Drive Project 113000068 City of Victoria Detention Structure Located Upstream of State Highway 113000069 Guadalupe County Detention on York Creek Project 113000037 Baldridge Creek Channel and Culvert Improvement and Detention Pond 113000036 Baldridge Creek Regional Detention Pond 113000001 Detention on the Blanco River 113000040 Regional Detention South of Mountain Crest Drive 113000039 Wilson Creek - Green Acres Dr. Improvement 113000047 Regional Detention on Peach Creek 113000010 65ft Channel Modification and Additional Culvert	26
113000066 City of Seguin - Culvert Improvements at Guadalupe River Drive Project 113000068 City of Victoria Detention Structure Located Upstream of State Highway 113000069 Guadalupe County Detention on York Creek Project 113000037 Baldridge Creek Channel and Culvert Improvement and Detention Pond 113000036 Baldridge Creek Regional Detention Pond 113000001 Detention on the Blanco River 113000040 Regional Detention South of Mountain Crest Drive 113000039 Wilson Creek - Green Acres Dr. Improvement 113000047 Regional Detention on Peach Creek 113000010 65ft Channel Modification and Additional Culvert	40
113000068 City of Victoria Detention Structure Located Upstream of State Highway 113000069 Guadalupe County Detention on York Creek Project 113000037 Baldridge Creek Channel and Culvert Improvement and Detention Pond 113000036 Baldridge Creek Regional Detention Pond 113000001 Detention on the Blanco River 113000040 Regional Detention South of Mountain Crest Drive 113000039 Wilson Creek - Green Acres Dr. Improvement 113000047 Regional Detention on Peach Creek 113000010 65ft Channel Modification and Additional Culvert 95	45
113000069 Guadalupe County Detention on York Creek Project 113000037 Baldridge Creek Channel and Culvert Improvement and Detention Pond 113000036 Baldridge Creek Regional Detention Pond 113000001 Detention on the Blanco River 113000040 Regional Detention South of Mountain Crest Drive 113000039 Wilson Creek - Green Acres Dr. Improvement 113000047 Regional Detention on Peach Creek 113000010 65ft Channel Modification and Additional Culvert	51
113000037Baldridge Creek Channel and Culvert Improvement and Detention Pond113000036Baldridge Creek Regional Detention Pond113000001Detention on the Blanco River113000040Regional Detention South of Mountain Crest Drive113000039Wilson Creek - Green Acres Dr. Improvement113000047Regional Detention on Peach Creek11300001065ft Channel Modification and Additional Culvert	52
113000036Baldridge Creek Regional Detention Pond6113000001Detention on the Blanco River7113000040Regional Detention South of Mountain Crest Drive8113000039Wilson Creek - Green Acres Dr. Improvement9113000047Regional Detention on Peach Creek911300001065ft Channel Modification and Additional Culvert9	53
113000001Detention on the Blanco River7113000040Regional Detention South of Mountain Crest Drive8113000039Wilson Creek - Green Acres Dr. Improvement9113000047Regional Detention on Peach Creek911300001065ft Channel Modification and Additional Culvert9	57
113000040Regional Detention South of Mountain Crest Drive8113000039Wilson Creek - Green Acres Dr. Improvement9113000047Regional Detention on Peach Creek911300001065ft Channel Modification and Additional Culvert9	67
113000039 Wilson Creek - Green Acres Dr. Improvement 113000047 Regional Detention on Peach Creek 113000010 65ft Channel Modification and Additional Culvert	79
113000047 Regional Detention on Peach Creek 113000010 65ft Channel Modification and Additional Culvert	81
113000010 65ft Channel Modification and Additional Culvert	91
	92
113000011 Plum Creek Detention Pond Upstream of IH35	94
	07
113000006 Plum Creek Tributary 3 Arbor Knot Dr. Improvement	80
113000027 Sherwood/Kingwood Drainage Improvements 10	09
113000007 Plum Creek Tributary 4 Sledge Rd. Improvement	13
113000062 City of Nixon-Wastewater System Flood Improvments 12	20
113000041 Improvements to Brookside Drive Culvert Crossing 13	38
113000042 Brookhollow Drive Drainage Improvements	50
113000063 City of San Marcos-Emergency Generators	80
113000052 Kerr County Back-up Power Generators 18	80
113000064 Victoria County-Emergency Generators	80
113000015 Improve Flood Warning Systems 18	86
113000061 City of Buda-Lifschutz Headwaters Voluntary Buyout	87
113000060 City of Victoria Back-up Power Generators	88
113000035 Guadalupe Street Automatic Flood Gates 18	88,

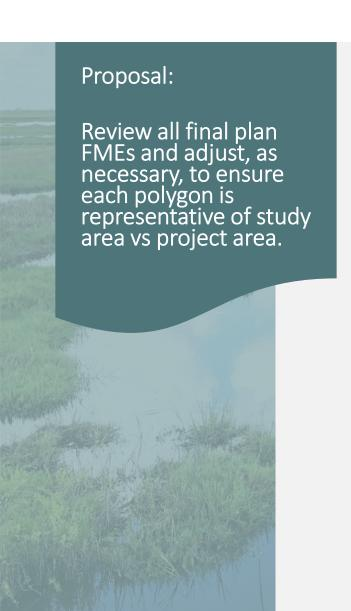
Region	Average of	
v	FMP Rank 🕶	
1	27	
3	49	
15	66	
12	67	
4	69	
14	76	
5	102	
10	105	
11	107	
6	109	
8	153	
9	153	
2	190	
7	191	

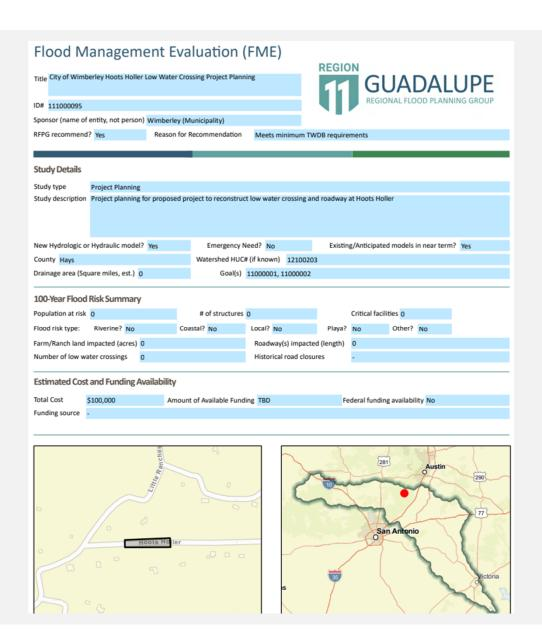
State Flood Plan - FMS Ranking Methodology



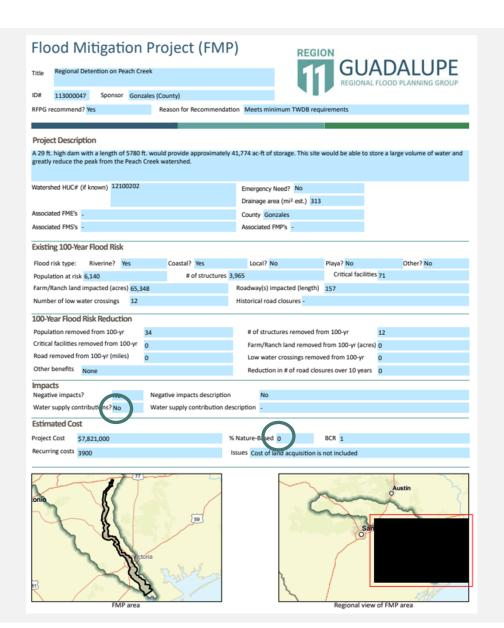
- FMS ranking criteria:
 - 65% Based on structures, population, critical facilities, LWC, roads, and farm/ranch acres at risk in FME area
 - 20% Based on structures, population removed from 100-yr floodplain
 - 5% percent NBS by cost
 - 10% Water Supply Benefit (Y/N)
- Region 11's 5 FMSs (region-wide) tied at Rank #8.













Meeting	Milestone Goals
May	Task 12 and 13 Updates Possible action to include additional FMXs
June	Draft/Final Changes to Amended Regional Flood Plan
July	July 14 Amended Regional Flood Plan due to TWDB

Agenda Item 9

Consider date and agenda items for next meeting

Wednesday, May 3rd at 2pm – GBRA, Seguin

Wednesday, June 27th at 2pm – GBRA, Seguin

Agenda Item 10
Public General
Comments

Public Comments limited to 3 minutes per speaker

Adjourn

Agenda Item 11